



think . innovate . transform

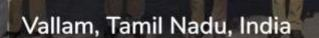
GEO TAGGED PHOTOS OF FACILITIES FOR SAFETY AND SECURITY



Criterion VII – Institutional Values and Best Practices

| Key Indicator | 7.1 | Institutional Values and Social Responsibilities |
|------------------|-------|--|
| Metric | 7.1.1 | Gender Equity |
| | | Specific facilities provided for women |

Group photo of securities



seas Ba


Google

PMU Bus Stop, SH 99A, Vallam, Tamil Nadu 613403, India Lat N 10° 43' 44.0256" Long E 79° 4' 20.5428" 13/02/21 10:09 AM

215° SW

ø

Safety and security









Thanjavur, Tamil Nadu, India PMU Bus Stop, Medical College Rd, Periyar Nagar, Thanjavur, Tamil Nadu 613403, India Lat N 10° 43' 44.0436" Long E 79° 4' 21.774" 19/02/21 09:54 AM


Counseling




Counseling




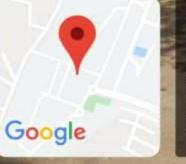













Vallam, Tamil Nadu, India Main Gate , PMIST, Vallam, Tamil Nadu 613403, India Lat N 10° 43' 49.4148" Long E 79° 4' 8.3712" 24/02/21 11:36 AM





In J LATHRASS

Vallam, Tamil Nadu, India TB I, PMIST, Vallam, Tamil Nadu 613403, India Lat N 10° 43' 49.4148" Long E 79° 4' 8.3712" 24/02/21 11:00 AM

S. Asokan, etc. e.s. end, ha

Vallam, Tamil Nadu, India TB I, PMIST, Vallam, Tamil Nadu 613403, India Lat N 10° 43' 49.4148" Long E 79° 4' 8.3712" 24/02/21 11:06 AM

-

REPLICATION CENTRE

Vallam, Tamil Nadu, India TB I, PMIST, Vallam, Tamil Nadu 613403, India Lat N 10° 43' 49.4148" Long E 79° 4' 8.3712" 24/02/21 11:07 AM




Vallam, Tamil Nadu, India TB I, PMIST, Vallam, Tamil Nadu 613403, India Lat N 10° 43' 49.4148" Long E 79° 4' 8.3712" 24/02/21 11:07 AM

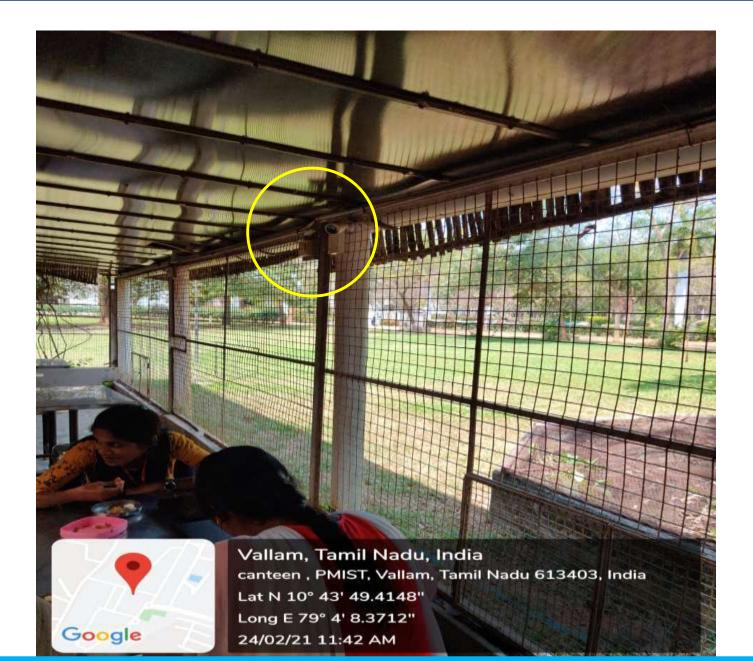
Vallam, Tamil Nadu, India TB I, PMIST, Vallam, Tamil Nadu 613403, India Lat N 10° 43' 49.4148" Long E 79° 4' 8.3712" 24/02/21 11:06 AM

- Bin

Google



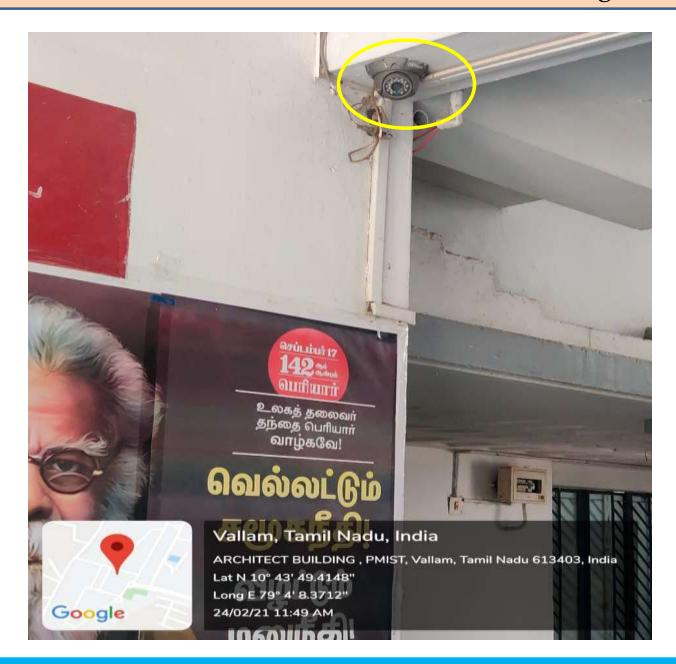








CCTV Camera at Architecture Building

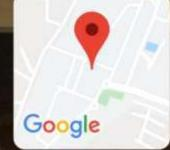


CCTV Camera at Education Building



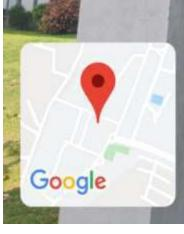
CCTV Camera at Education Building






Vallam, Tamil Nadu, India B.ED BUILDING , PMIST, Vallam, Tamil Nadu 613403, India Lat N 10° 43' 49.4148" Long E 79° 4' 8.3712" 24/02/21 11:52 AM

CCTV Camera at Education Building



Vallam, Tamil Nadu, India B.ED BUILDING , PMIST, Vallam, Tamil Nadu 613403, India Lat N 10° 43' 49.4148" Long E 79° 4' 8.3712" 24/02/21 11:54 AM









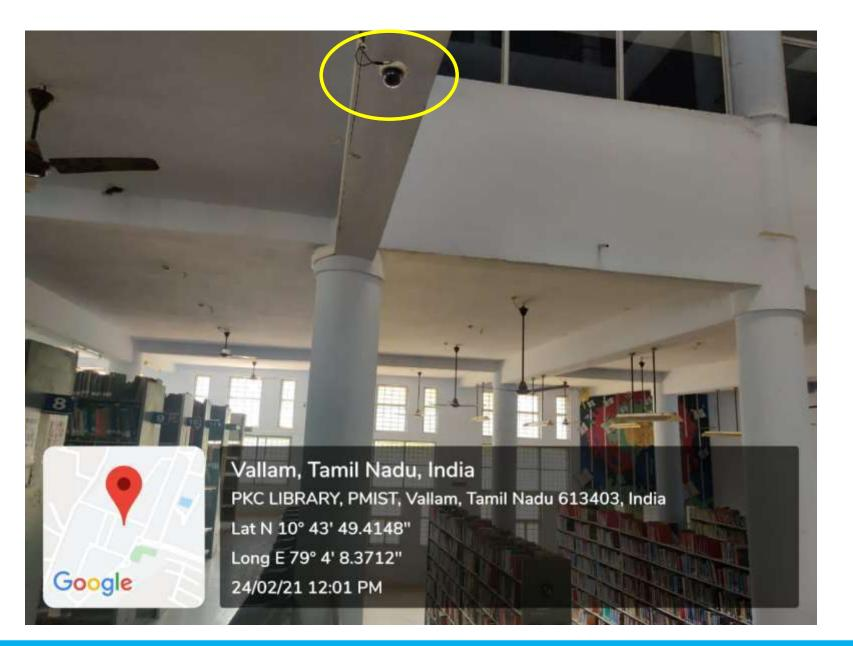
Google

Vallam, Tamil Nadu, India PKC LIBRARY, PMIST, Vallam, Tamil Nadu 613403, India Lat N 10° 43' 49.4148" Long E 79° 4' 8.3712" 24/02/21 12:06 PM














Vallam, Tamil Nadu, India PKC & PKC EXTN , PMIST, Vallam, Tamil Nadu 613403, India Lat N 10° 43' 49.4148" Long E 79° 4' 8.3712" 24/02/21 12:13 PM





Common room in Architecture Building

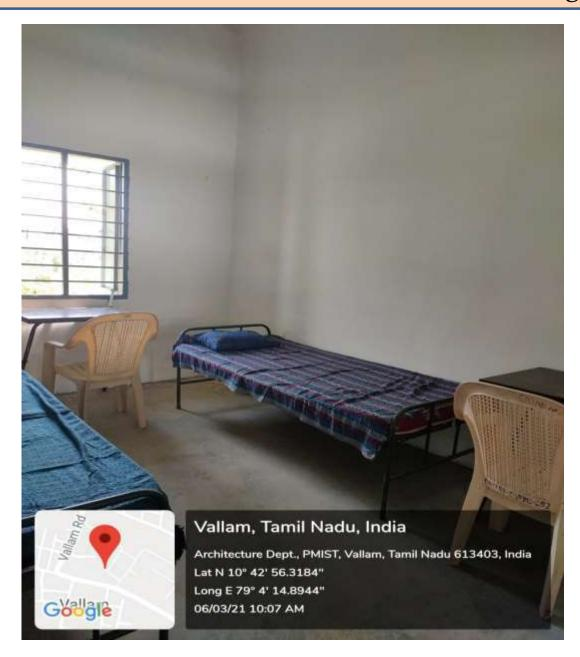




Vallam, Tamil Nadu, India

Architecture Dept., PMIST, Vallam, Tamil Nadu 613403, India Lat N 10° 42' 56.3184" Long E 79° 4' 14.8944" 06/03/21 10:06 AM

Common room in Architecture Building



Common room in Technology Block I (TB –I)





NAGAMMAI DAY CARE CENTRE

Vallam, Tamil Nadu, India Nagammai Day Care Centre, PMIST, Vallam, Tamil Nadu 613403, India Lat N 10° 42' 56.3184" Long E 79° 4' 14.8944" 13/03/21 12:53 PM